KITTHAS COUNTY

KITTITAS COUNTY COMMUNITY DEVELOPMENT SERVICES

411 N. Ruby St., Suite 2, Ellensburg, WA 98926

CDS@CO.KITTITAS.WA.US Office (509) 962-7506

DATE STAMP IN BOX

Fax (509) 962-7506 Fax (509) 962-7682

"Building Partnerships - Building Communities"



BOUNDARY LINE ADJUSTMENT

(Adjustment of lot lines resulting in no new lots, as defined by KCC 16.08.055)

NOTE: If this Boundary Line Adjustment is between multiple property owners, seek legal advice for conveyance of property. This form <u>does not</u> legally convey property.

Please type or print clearly in ink. Attach additional sheets as necessary. Pursuant to KCC 15A.03.040, a complete application is determined within 28 days of receipt of the application submittal packet and fee. The following items must be attached to the application packet.

REQUIRED ATTACHMENTS

	The second secon	
U V V U S	eparate application must be filed for <u>each</u> boundary line adjustment request. Unified Site Plan of existing lot lines and proposed lot lines with distances of all existing well heads and septic drainfields. Signatures of all property owners. Varrative project description (include as attachment): Please include at minimum the following the project description (include as attachment).	llowing information in your
p	escription: describe project size, location, water supply, sewage disposal and all roposal; include every element of the proposal in the description. For preliminary approval , please submit a sketch containing the following elements.	qualitative features of the
2 3 4	 a. The boundary of the segregation: a. The boundary lines and dimensions b. Sub-Parcel identification (i.e. Parcels A, B, C or Lots 1, 2, 3, etc.) Show all existing buildings, well heads and drain fields and indicate their distances fi property lines AND from the proposed property lines. If you have a copy of an origi A new survey will not be needed until preliminary approval has been granted. Provide legal descriptions for each proposed tax parcel and identify by letter or numb Example: Parcel A – The North 75 feet of the West 400 feet of the Southwest quarter of the Southwest quarter of Section 02; Township 20 North; Range 16 East; W.M.; Except the West 30 or final approval (not required for initial application): Legal descriptions of the proposed 	nal survey, please attach. Der use on the map. t quarter of the Southwest feet thereof for roads.
\$9		MAY 2 2 2012 KITTITAS COUNTY CDS
	FOR STAFF USE ONLY	
Applicat	ion Received By (CDS Staff Signature): DATE: 5-22-17 RECEIPT #	PAID MAY 2 2 2012

	OPTIONAL ATTACHMENTS An original survey of the current lot lines. (Please do not submit a new survey of the proposed a parcels until after preliminary approval has been issued.) Assessor COMPAS Information about the parcels.					
			GENERAL APPLICATION INFORMATION			
1.		Name, mailing addre Landowner(s) signatu	ess and day phone of land owner(s) of record: re(s) required on application form			
		Name:	JOSE ROBERTO			
		Mailing Address:	801 CARRUL RD.			
		City/State/ZIP:	ELLENSBURG, WA 98926			
		Day Time Phone:	968-9056			
		Email Address:				
2.			ess and day phone of authorized agent, if different from landowner of record: is indicated, then the authorized agent's signature is required for application submittal.			
		Agent Name:	Chuck Cruse			
		Mailing Address:	217 = 416			
		City/State/ZIP:	Ellensburg WA 98926			
		Day Time Phone:	962-8242			
		Email Address:	cruse and assoc @Kvalley.com			
3.			ess and day phone of other contact person owner or authorized agent.			
		Name:				
		Mailing Address:				
		City/State/ZIP:				
		Day Time Phone:				
		Email Address:	Minimum and a second of the se			
4.		Street address of property:				
		Address:	CARROL RD.			
		City/State/ZIP:	ELENSBURG, WA 98926			
5.		Legal description of	property (attach additional sheets as necessary): V4 18-17-20 MMA PORTION SEVY 13-17-19			

Land Use Information: Zoning: AG-20 Comp Plan Land Use Designation: RURAL
Page 2 of 3

(acres)

Property size: 114.96

6.

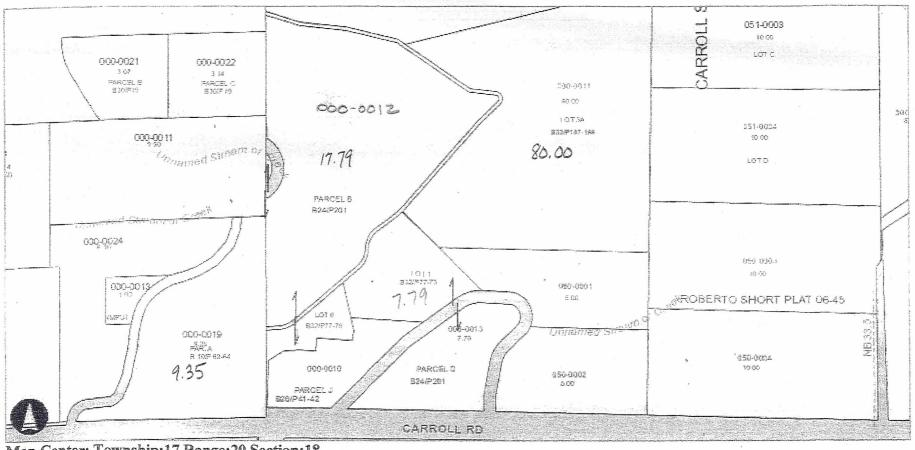
7.

8.	Existing and Proposed Lot Information	
	Original Parcel Number(s) & Acreage (1 parcel number per line)	New Acreage (Survey Vol, Pg)
	17-20-18000-0012 17.	79 15.42
	17-19-13000-0019 9.	35 11.72
	17-20-18000-0013 7	.79 4.17
	17-20-18000-0011 8	0.00 83.62
	APPLICANT IS:OWNER	PURCHASERLESSEEOTHER
		1/6/1/
		AUTHORIZATION
	with the information contained in this information is true, complete, and accomplete,	s) to authorize the activities described herein. I certify that I am familiar is application, and that to the best of my knowledge and belief such curate. I further certify that I possess the authority to undertake the the agencies to which this application is made, the right to enter the proposed and or completed work.
		ee a buildable site, legal access, available water or septic areas, for
parcel r	eceiving approval for a Boundary Lin	e Adjustment.
	correspondence and notices will be trans nt or contact person, as applicable.	smitted to the Land Owner of Record and copies sent to the authorized
Signatui	re of Authorized Agent:	Signature of Land Owner of Record
(REOUI	(RED if indicated on application)	(Required for application submittal):
Place		-22-12 x fax A. Pell Vadate 5-22-13
N <u>IVIU</u>	Male 5	1 . Weave Made
THIS FO	ORM MUST BE SIGNED BY COMMUN	ITY DEVELOPMENT SERVICES AND THE TREASURER'S OFFICE
entra diversity		IITTAL TO THE ASSESSOR'S OFFICE.
	TRE	ASURER'S OFFICE REVIEW
m. e		
Tax Stati	us: By:	Date:
	COMMUNITY	DEVELOPMENT SERVICES REVIEW
(.)	This BLA meets the requirements of Ki	
	Deed Recording Vol Page	Date**Survey Required: Yes No
Car	d#:	Parcel Creation Date:
	Split Date:	Current Zoning District:
	iminary Approval Date:	
	l Approval Date:	

			Ken	NEVERVE
8.	Existing and Proposed Lot Infor	mation	REVISED	IIIN O O OOO
	Original Parcel Number(s) & Acre	age	New Acreage	JUN 0 8 2012
	(1 parcel number per line)		(Survey Vol, Pg)	KITTITAS COUNTY
	17-20-18000-0012	17.79	15.42 15.53	CDS
	17-19-13000-0019	9.35	1472 11.61	
	17-20-18000-0013	3 7.79	4.17	
	17-20-18000-00	11 80.00	83.62	ativativati en manacat fullation de notationation per especial especial de la constantina del constantina de la constantina de la constantina del constantina de la constantin
	APPLICANT IS: V OWNE	RPURCHA	SERLESSEE	OTHER
			RIZATION	a that I am Garattian
9.			ize the activities described herein. I certify on, and that to the best of my knowledge	
	information is true, complete,	and accurate. I	further certify that I possess the authority	to undertake the
	above-described location to ins		ies to which this application is made, the nd or completed work.	right to enter the
NOTE			•	
	CE: Kittitas County does not l receiving approval for a Bound		able site, legal access, available water o ent.	r septic areas, for
	ll correspondence and notices wi zent or contact person, as applica		the Land Owner of Record and copies sen	t to the authorized
Signa	ture of Authorized Agent:		Signature of Land Owner of Record	
				/
(REQ	UIRED if indicated on applicati	on)	(Required for application submittal):	
XM	wholl crue of	ate) 5-22-13	2 x for of Jelli the	Tate) 5-22-12
Printle of the last				
THIS			XOPMENT SERVICES AND THE TREAS	URER'S OFFICE
	PRIOR	O SUBMITTAL TO	THE ASSESSOR'S OFFICE.	
		TREASURER'S	OFFICE REVIEW	
Tax St	tatus:	Ву:	Date:	
			MENT SERVICES REVIEW	
.() This BLA meets the requireme			
			**Survey Required: Yes	
	Card #:		Parcel Creation Date:	
	ast Split Date:		Current Zoning District:	
	reliminary Approval Date:		Ву:	
Fi	nal Approval Date:		Ву:	

Enter title here

ORIGINAL EXISTING



Map Center: Township:17 Range:20 Section:18

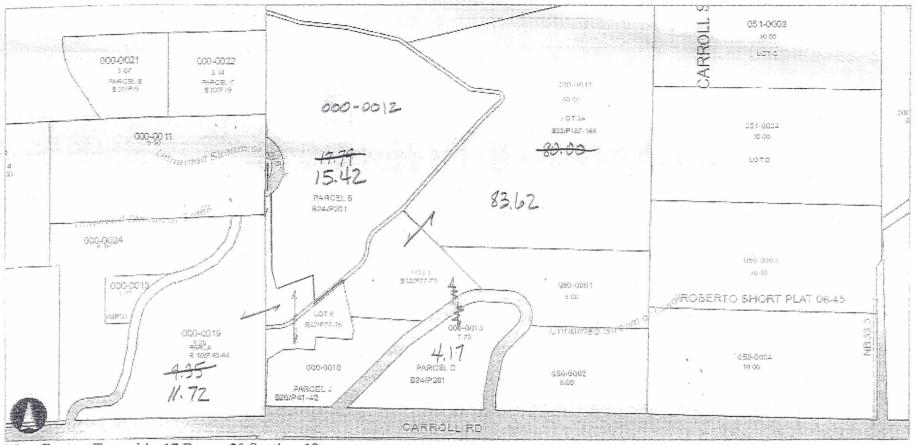
Kittitas County Disclaimer

Kittitas County makes every effort to produce and publish the most current and accurate information possible. No warranties, expressed or implied, are



provided for the data, its use, or its interpretation. Kittitas County does not guarantee the accuracy of the material contained herein and is not responsible for any use, misuse or representations by others regarding this information or its derivatives.

Enter title here




Map Center: Township:17 Range:20 Section:18

Kittitas County Disclaimer

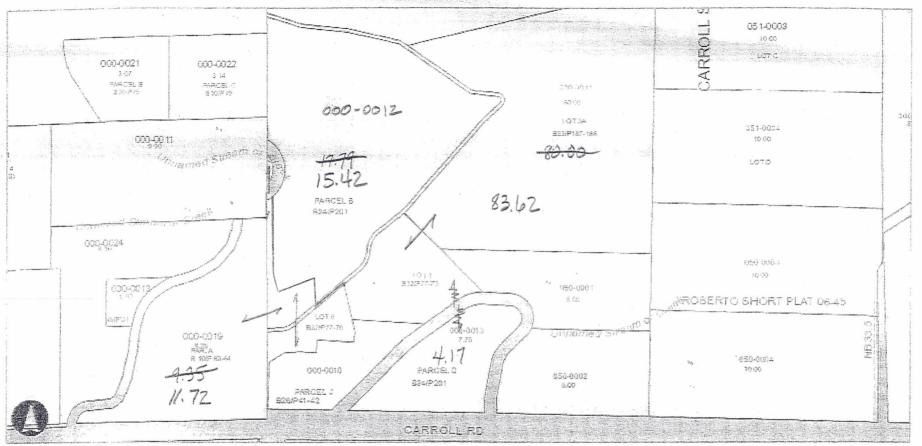
Kittitas County makes every effort to produce and publish the most current and accurate information possible. No warranties, expressed or implied, are

provided for the data, its use, or its interpretation. Kittitas County does not guarantee the accuracy of the material contained herein and is not responsible for or representations by others regarding this information or its derivatives.



PROPOSED

Enter title here



Map Center: Township:17 Range:20 Section:18

Kittitas County Disclaimer

Kittitas County makes every effort to produce and publish the most current and accurate information possible. No warranties, expressed or implied, are



provided for the data, its use, or its interpretation. Kittitas County does not guarantee the accuracy of the material contained herein and is not responsible for any use, misuse or representations by others regarding this information or its derivatives.



KITTITAS COUNTY PERMIT CENTER 411 N. RUBY STREET, ELLENSBURG, WA 98926

RECEIPT NO.:

00014214

COMMUNITY DEVELOPMENT SERVICES (509) 962-7506

PUBLIC HEALTH DEPARTMENT (509) 962-7698

DEPARTMENT OF PUBLIC WORKS

(509) 962-7523

Account name:

025522

Date: 5/22/2012

Applicant:

ROBERTO, JOSE G ETUX

Type:

check # 5014

Permit Number	Fee Description	Amount
BL-12-00012	BOUNDARY LINE ADJUSTMENT MAJOR	225.00
BL-12-00012	BLA MAJOR FM FEE	65.00
BL-12-00012	PUBLIC WORKS BLA	90.00
BL-12-00012	ENVIRONMENTAL HEALTH BLA	175.00
	Total:	555.00